Supplementary Material

Nest radius (m)	Size	Tree size, dbh (cm)
2	Sapling	< 5
4	Small	5 - 14.9
12	Medium	15 - 29.9
20	Large	\geq 30

Tab. S1 - Living trees measurement of different girth classes for mixed cropping and forest swamp plots.

iForest – Biogeosciences and Forestry – doi: 10.3832/ifor3700-014

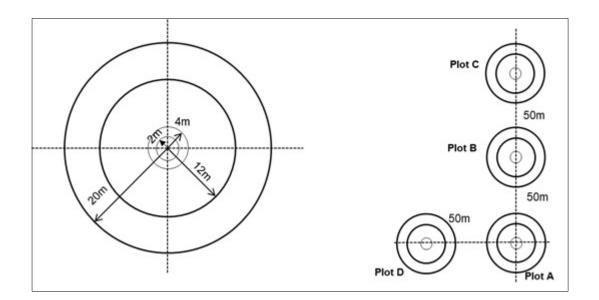
Plot	Soil depth	Horizon	Description
Mixed crops	0-12	Oa	Very dusky red (2.5YR 2.5/2) to reddish black (2.5YR 2.5/1), Highly decomposed sapric organic material, dry loose, with new roots.
	12-38	Oe	Very dusky red (2.5YR 2.5/2) to reddish black (2.5YR 2.5/1), partly decomposed hemic material
	38-85	Oe	Very dusky red (2.5YR 2.5/2), partly decomposed hemic material, decomposed woody material (30%) below 70 cm.
	85-175	Oi	Dark reddish brown (5YR3/2), fibric material mixed with clay
	> 175		Sulfidic marine clay, massive
Forest	0-15	Oa	Dark reddish brown (5YR 3/2), highly decomposed sapric material, dry loose, with new roots
	15-50	Oa	Dark reddish brown (5YR 3/2), highly decomposed sapric material
	50-100	Oawd	Dark reddish brown (5YR 3/2), partly decomposed sapric, decomposed woody material (>40%) below 75 cm
	100-150	Oe	Dark reddish brown (5YR 3/2), highly decomposed hemic material
	150-200	Oe	Dark reddish brown (2.5YR3/3), partly decomposed hemic material, decomposed woody material (25%)
	320-380	Oe	Dark reddish brown (2.5YR3/3), partly decomposed hemic material, decomposed woody material (25%)
	> 380		Sulfidic marine clay, massive

Tab. S2 - Peat profile description for mixed cropping and forest swamp plots.

Vijayanathan J, Ishak MF, Parlan I, Omar H, Ahmed OH, Lion M, Hassan MG, Jong RM, Samah AK (2021). Temporal patterns control carbon balance in forest and agricultural tropical peatlands in North Selangor, Malaysia

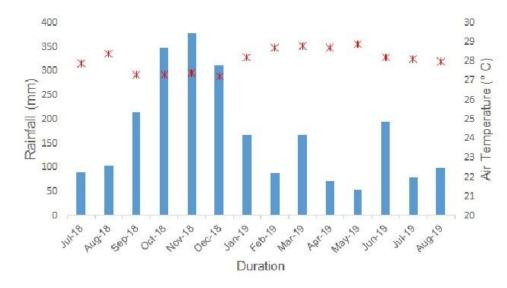
iForest – Biogeosciences and Forestry – doi: 10.3832/ifor3700-014

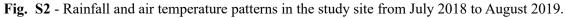
Fig. S1 - Layout of a sampling plot design and a cluster of plots that was used in this study.



Vijayanathan J, Ishak MF, Parlan I, Omar H, Ahmed OH, Lion M, Hassan MG, Jong RM, Samah AK (2021). Temporal patterns control carbon balance in forest and agricultural tropical peatlands in North Selangor, Malaysia

iForest - Biogeosciences and Forestry - doi: 10.3832/ifor3700-014





Rainfall KAir temperature

Vijayanathan J, Ishak MF, Parlan I, Omar H, Ahmed OH, Lion M, Hassan MG, Jong RM, Samah AK (2021). Temporal patterns control carbon balance in forest and agricultural tropical peatlands in North Selangor, Malaysia

iForest - Biogeosciences and Forestry - doi: 10.3832/ifor3700-014

Fig. S3 - Water filled pore space at the study site (August 2018 – August 2019). Individual points with the same letters are not significantly different at $p \le 0.05$ according to SNK test.

