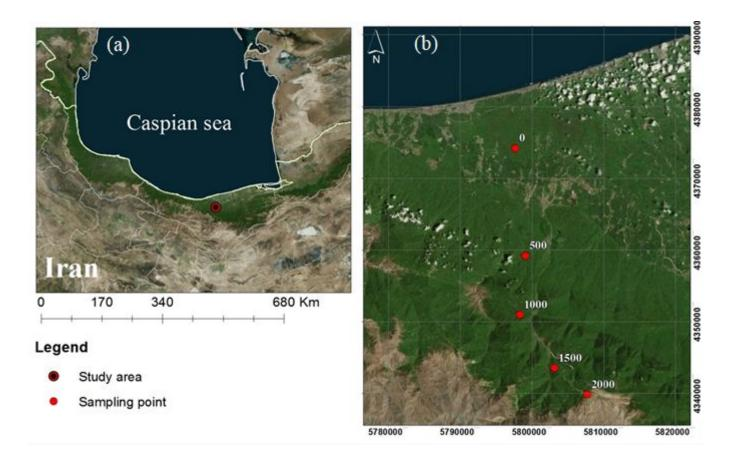
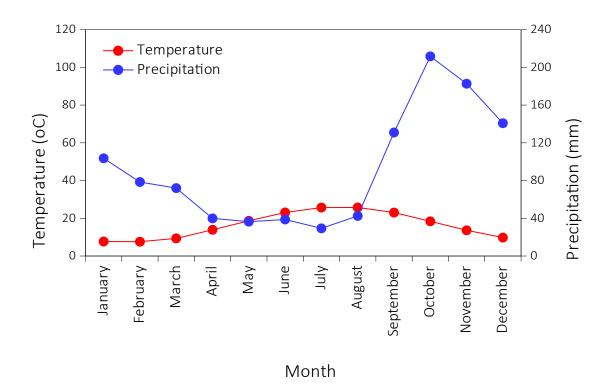
## **Supplementary Material**


Fig. S1 - (a) The Central Caspian region of northern Iran; (b) the study site at the Experimental Forest Station (Vaz watershed). ArcGIS elaborate.



**Fig. S2** - Mean monthly air temperature (°C) and precipitation (mm) at the study site based on the Noushahr city metrological station report.



**Fig. S3** - Two examples of humus profiles at the sea level (0 m a.s.l. - PMF). Left Profile: Mesomull form (with a discontinuous vOL and maA diagnostic horizons) and right profile: Oligomull form (with a vOL, presence of a discontinuous zoOF and maA horizons).




**Fig. S4** - Two examples of humus profiles at the 500 m a.s.l. altitute (LMMF). Left Profile: Eumull form (with a presence of a discontinuous nOL and a biomacrostructured maA horizon with Endogeic and Anecic earthworm activity) and right profile: Mesomull form (with a discontinuous vOL and maA horizon with Endogeic and Anecic earthworm activity).



**Fig. S5** - Two examples of humus profiles at the 1000 m a.s.l. altitute (MMMF). Left Profile: Leptoamphi form (with a presence of a discontinuous or thin zoOH and a biomacrostructured maA horizon with Epigeic and Anecic earthworm activity) and right profile: Oligomull form (with a vOL, presence of a discontinuous zoOF and maA horizons).



**Fig. S6** - One example of humus profile at the 1500 m a.s.l. altitute (HMPF). Eumacroamphi form (with a presence of dark zoOH and a biomacrostructured with fine and coarse rocks on a maA horizon with low Epigeic earthworm activity).



**Fig. S7** - Two examples of humus profiles at the 2000 m a.s.l. altitute (F-GE). Left Profile: Rhizo Mesomull form (with a discontinuous vOL and rhiA horizon) and right profile: Rhizo Oligomull. Presence of pockets of OF horizon (with a vOL - grass leaves in this case -, presence of a rhiA horizon).



**Tab. S1** - Humus systems (Mull, Rhizo Mull and Amphi), Humus forms (Eumell, Mesomull, Oligomull, Rhizo Mesomull, Rhizo Oligomull and Rhizo Dysmull; Leptoamphi, Eumacroamphi and Eumesoamphi and Pachyamphi) and their diagnosic horizons. Legend: nOL = new litter; vOL = old degraded litter; zoOF = zoogenic OF horizon; humic material (litter reduced in very small rests and animal droppings)  $\leq 70\%$  of horizon volume; zoOH = zoogenic OH horizon, present of living animals and humic material > 70%; transition = thickness of the transitional uncertain (it is difficult to assign this layer to a specific horizon) passage between organic and organic-mineral horizons; meA = mesostructured A horizons (no net dominance of a particular size of aggregates); maA macrostructured A horizons (aggregates of  $\emptyset > 4$  mm dominate in volume over other aggregates); different color according diagnostic horizons = present and continuous, i.e. covering all ever the soil; disc pock = horizon covering punctually the soil in pockets or discontinuously; ecological earthworm activity such as Endogeic and Anecic.

	Terrestrial humus systems and forms									
Diagnostic horizons	Mull			Rhizo Mull			Amphi			
	Eumull	Mesomull	Oligomull	Rhizo Mesomull	Rhizo Oligomull	Rhizo Dysmull	Leptoamphi	Eumacroam phi	Eumesoamp hi	Pachyamphi
nOL	disc pock								disc pock	disc pock
vOL		disc pock		disc pock						
zoOF			disc pock		disc pock					
zoOH							$\leq 1$ mm	$\geq 1 \text{ mm}$	< 3 mm	$\geq$ 3 mm
Transition O/A	< 3 mm	< 3 mm	< 3 mm	< 3 mm	< 3 mm	< 3 mm	< 5 mm	< 5 mm	$\geq$ 5 mm	$\geq$ 5 mm
maA			or							
meA										
rhiA										
Earthworm activity	Endogeic and Anecic with high activity			Endogeic and Anecic with low activity			Epigeic and/or Anecic present		Epigeic and Anecic rarely present	