

The effect of soil conditions on submountain site suitability for Norway spruce (*Picea abies* Karst.) in Central Europe

Pavel Samec⁽¹⁾, Jiří Volánek⁽¹⁾, Ladislav Holík⁽¹⁾, Petra Rychtecká⁽²⁾, Marie Balková⁽¹⁾, Valerie Vranová⁽¹⁾

Norway spruce (Picea abies [L.] Karst.) occurred rarely at submountain altitudes before reaching its present position as the most important economic tree species in Central Europe. Spruce cultivation outside of natural sites is under constant threat from harmful agents. In this study, we focused on the indication of potentially suitable planting sites for Norway spruce in areas of protected submountain (< 700 m a.s.l) populations using linear discriminant analysis (LDA) of soil properties in oak-beech, mixed and spruce stands in the territory of the Czech Republic. The soil A-horizon properties in mixed stands were more similar to those in spruce than in broadleaved stands; stand mixtures resulted in lower soil property separability than the localization of individual populations (57% and 85%, respectively). The suitable sites were defined by acid phosphomonoesterase > 151 μ g hour⁻¹, soil porosity > 63%, aeration > 53%, bulk density < 0.86 g cm⁻³, cation exchange capacity < 18 cmol⁺ kg⁻¹, C_{org} < 9% and N_{tot} < 0.5% in clusters comprising the Bohemian highlands, North Bohemian rock cities and the Outer Western Carpathians. The LDA of soil properties offered a useful tool for assessing both naturalness and forest threats to support sustainable management.

Keywords: Site Series, Spruce Cultivation, Soil Organic Matter, Extracellular Enzyme Activity

Introduction

Norway spruce (Picea abies [L.] Karst.) is one of the most important European coniferous tree species from an economic perspective (Jansen et al. 2017). While this species has economic importance within areas of natural occurrence, not all sites are entirely suitable for long-term survival. Spruce cultivation outside of its natural sites is constantly under threat from harmful agents (Klimo et al. 2000). The establishment of economically suitable spruce sites relies on a combination of sustainable forestry processes that increase yield sustainability and minimum pest control measures (Rametsteiner & Sotirov 2015). However, environmental change affects suitable conditions for all living organisms, thus placing demands on the way in which site suitability under a changing climate is

assessed (Vacek et al. 2017).

Site suitability is evaluated for forest tree species by population mapping, growth demands and productivity typification. Norway spruce forms two distinctive populations, the Northern European and Central European-Balkan populations (Caudullo et al. 2016). The Central European population is further divided into individual mountain ranges due to the varying impacts of Quaternary climate changes. Warm Quaternary interglacial periods pushed spruce populations into the mountain spruce vegetation tier or into the boreal zone after the retreat of the continental glaciation. In contrast, spruce survived ice ages in deep intermountain valleys (Tollefsrud et al. 2008). Global warming has mostly affected submountain forests, while the stock increment of mountain forests has increased

□ (1) Department of Geology and Soil Science, Faculty of Forestry and Wood Technology, Mendel University, Zemedelská 3, CZ-613 00 Brno (Czech Republic); (2) Department of Forest Botany, Dendrology and Geobiocoenology, Faculty of Forestry and Wood Technology, Mendel University, Zemedelská 3, CZ-613 00 Brno (Czech Republic)

@ Pavel Samec (psamec@post.cz)

Received: Nov 10, 2022 - Accepted: May 22, 2023

Citation: Samec P, Volánek J, Holík L, Rychtecká P, Balková M, Vranová V (2023). The effect of soil conditions on submountain site suitability for Norway spruce (*Picea abies* Karst.) in Central Europe. iForest 16: 210-217. - doi: 10.3832/ifor4262-016 [online 2023-07-31]

Communicated by: Luigi Saulino

(Ďursky et al. 2006). Similarly, the spruce submountain population appears to be more vulnerable to warming than broadleaved tree species.

The Central European-Balkan submountain spruce population was originally composed of remnants after the Quaternary cold periods (Puhe & Ulrich 2001). The significance of the residual populations lies in the fact that the spread of spruce in the interglacial times commenced with these populations. Spruce may easily reproduce by the transfer of pollen and seeds by the wind. Seeds are quickly taken up in both the open areas and the shade of older forest stands. A characteristic difference between spruce and other Central European coniferous trees is a shallow root system, which makes spruce demanding in regard to soil moisture; this regulates the transpiration flow, such as in the humid environment, to avoid suffering from stagnant soil unoxygenated water (Børja et al. 2013).

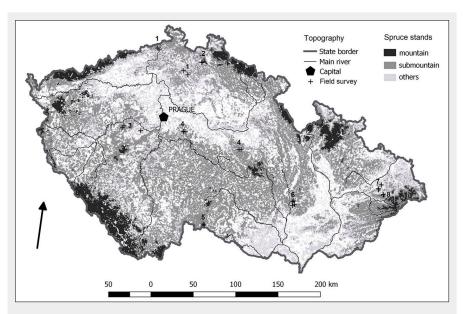
Submountain spruce populations survive in cold valleys thanks to constant soil moisture and the reduced competitiveness of broadleaved trees (Funda et al. 2009). Under such conditions, the occurrence of spruce contributes to forest adaptability by maintaining biodiversity. Spruce complements the tree composition and co-determines niches for soil organisms by increasing the supply of more slowly decomposing humus (Vacek et al. 2017). Soil organic accumulation around weathered rock particles increases the site water-holding capacity (Guevara & Vargas 2019). Increasing the soil water-holding capacity reduces the runoff rate, thus protecting the site from desiccation and simultaneously mitigating the effects of extraordinary rainfall.

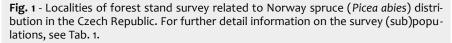
The direct tree effect on soil properties is usually limited to surface humus, and it declines rapidly with increasing the depth through mineral horizons. Spruce is less demanding in regard to subsoil acidity, despite it accelerates local soil acidification (Klimo et al. 2006). While conifer humus acidifies soil due to reduced litter decomposition under higher C/N and acid-forming cation activities, nutrient access through rhizosphere bacterial activity is independent of tree species (Bonifacio et al. 2008, Uroz et al. 2016). In alkaline subsoil, spruce has proven to be less competitive than broadleaved trees, which accelerate seed germination through more efficient decomposition of leaf litter in the presence of Ca2+ (Vacek et al. 2017).

Despite its tolerance to acidic soils, Norway spruce is very sensitive to acidic atmospheric deposition. Environmental loads due to acidification and desiccation owing to global warming have caused both extensive spruce stand decline and weakened resistance against pathogenic fungi and harmful insects (Grodzki et al. 2010). Declining submountain spruce populations affect both managed stands and indigenous communities. The decline of residual spruce populations has subsequently threatened the ability of submountain forests to adapt to global climate change (Grüneberg et al. 2014).

The aim of the present study was to distinguish between suitable and unsuitable spruce sites in the Central European submountain altitudes through different correlations among soil properties. Central European forests have been extensively transformed into spruce plantations, which have subsequently been affected by the simultaneous effects of acid deposition and climate change (Jansen et al. 2017). Soil properties, however, have remained part of the permanent growth conditions, which do not rapidly alter as a consequence of the aftermath transformation of tree species composition. Correlations between soil water-holding capacity and soil chemistry indicate the limits of forest tree species competitiveness (Berger & Hager 2000). Thus, soil correlations represent ecosystem property substitutions, where the lack of one quantity allows tree species occurrence due to the excess of another quantity along the margins of suitable sites (Ehrlich & Mooney 2018). Soil property substitutions cause differences between forest communities with the same dominant tree species on the one hand and between sites with different tree species on the other, despite the same soil group and relief (Samec et al. 2021).

Tree species survival at a site is supported through biochemically controlled access to limited nutrients. Biochemical nutrient access supports tree species through the formation of extracellular enzyme complexes with soil particles (Schloter et al. 2018). The effectiveness of enzyme complexes is related to the time that they remain active outside the mother cells. The period of extracellular activity depends on the soil organic matter content and on the rock at the site. The enzyme complexes increase the dependence of nutrient availability on stable growth conditions. Thus, plant effects on soil properties are less significant due to enzyme complex activity (Angst et al. 2021). In this way, comparing the effects of soil particles on enzyme activity can help to indicate suitable growth conditions for





spruce and broadleaved stands (Lehmann & Kleber 2015).

Material and methods

Submountain forests

Several submountain sites of Norway spruce were selected throughout the territory of the Czech Republic (CR), where extensive spruce stand cultivations can be found. The natural proportion of Norway spruce in the CR was 11.2%. The present-day proportion of spruce is 49.5% due to plantations outside of its natural sites (MACR 2020). Natural spruce populations are generally divided into submountain (< 700 m a.s.l), mountain (700-1100 m a.s.l.) and high mountain (> 1100 m a.s.l.) populations (Cvrčková et al. 2011). The spruce proportion was only 0.19% in the submountain forests, 20% in the mountain forests and over 79% in the high-mountain forests. The current proportion of spruce is almost 27% in submountain forests, 68% in mountain forests and 88% in high-mountain forests (Hlásny et al. 2016). At the same time, almost 70% of Central European submountain forests were naturally formed by common beech (Fagus sylvatica) and oaks (Quercus sp.), while their current representation in submountain altitudes is only 10% (Culek 2013).

Soil survey

Field sampling

The suitable spruce sites were distinguished by comparing selected pairs of the involved mature mixed stands with natural spruce regeneration and pure broadleaved and spruce stands larger than 0.25 ha located in the same soil series at altitudes < 700 m a.s.l. during 2017-2020. The stands were selected from forest areas with natural submountain spruce populations (Funda et al. 2009). The natural submountain spruce population in the territory of the CR consists of 11 subpopulations, from which we selected eight with protected spruce stands (Čáp et al. 2017 – Fig. 1). Each of the eight subpopulations was surveyed using repeated selection of representative protected stand types in an 8 × 8 km grid (Grüneberg et al. 2014). Spruce and mixed stands were selected from gene platforms in database ERMA 2 managed by the Forest Management Institute Brandýs nad Labem, while broadleaved stands were selected in spatially related reserves. Each forest stand pair was acquired by the process of repetition. The longest feasible distance between each forest stand type pair in the grid was based on criteria at the national level for temperate forest monitoring. The selection of representative forest stand pairs was based on inventory survey criteria (Cools et al. 2014). The application of pairs allowed for a more accurate calculation of average values than medians in small samples (Horn et al. 1998).

The soil under spruce natural regenera-

tion was sampled where spruce formed advanced growth (> 20 cm tall) to the understory (< 10 m tall), including > 25% of the total stand canopy. In each case, common soil characteristics were assessed using the same types of subsoil and relief. The soil series were characterized by representation of matrices and patches of soil groups according to WRB-ISSS-ISRIC (Sedláček et al. 2009). Relief was typed using classification of altitude intervals and relative elevation (Perko et al. 2015). Spruce stands were selected from homogeneous forests. Broadleaved stand type was chosen from forests where beech or oak represented > 50% of the total stand basal area (Horáček et al. 2011).

Soil analysis

The soil survey included sampling and chemical analysis of the surface humus (Hhorizon) and A-horizon in the mixed samples from three pits located on a diagonal line inside the plot at each selected forest stand. Plots were defined by a perimeter half the mean stem height from the stand margin (Reininger et al. 2011). Each soil sample was measured for pH, cation exchange capacity (CEC) and base saturation (BS) according to EMEP-LRTAP procedures (Novotny et al. 2016), for organic carbon (C_{org}), total nitrogen (N_{tot}) and microbial carbon (C_{mic}) contents spectrophotometrically (Vance et al. 1987) and for activities of urease, phosphomonoesterase and catalase. The urease (Kandeler & Gerber 1988) and acid phosphomonoesterase activities (Rejšek 1991) were determined by comparative incubation, while the catalase activity was determined volumetrically (Alef & Nannipieri 1995). Ureases and phosphatases access shortcoming nitrogen and phosphorus substances under aerobic conditions in the presence of catalase (Zahir et al. 2001). The A-horizons were also characterized gravimetrically to determine particle-size composition according to the USDA (Burt 2004), bulk (D_d) and specific (D_s) densities, water-holding capacity (WHC), porosity (P) and aeration (A) (Samec et al. 2021).

Statistical assessment

Site suitability for submountain spruce was assessed using linear discriminant analysis (LDA) among the stand types and forest areas selected. Assumptions for using LDA were validated through tests on input data normality and through analysis of variance between covariance matrices from soil properties in comparable stand types and forest areas at p < 0.05. Data normality was verified by assessing of skewness (A₁) and elevation (E₁). A tolerable level of departure from normal data distribution was confirmed by homogenous variance between covariance matrices (Dillon & Goldstein 1984). The properties in H- or A-horizons suitable for spruce were estimated by discriminant functions in the following form (Salazar et al. 2011 eqn. 1):

$$Z_i = \sum_{k=1}^{q} a_q \cdot x_{iq} \tag{1}$$

where *i* is the number of forest stands sampled; *q* is the number of soil properties; *Z*_i is the standardized classification coefficient of the forest stand type; *a* is the discriminant vector parameter determined by the ratio of differences in the independent variables compared ($\tilde{x}_i - \tilde{x}_{j+1}$) with the covariance matrix (*Q*) and *x* is the standardized independent variable (eqn. 2):

$$a_q = \frac{\left(\bar{x}_j - \bar{x}_{j+1}\right)}{Q} \tag{2}$$

where *j* is the number of classified stand types. The threshold point for the correspondence between soil properties and stand type (*C*) was determined by means of the semisum between averages of classification coefficients from the forest stands with the value of stand type discrimination (Z_i – eqn. 3):

$$C = \frac{\bar{Z}_j + \bar{Z}_{j+1}}{2} \tag{3}$$

(4)

where (eqn. 4):

$$\bar{Z}_{j} = \frac{\sum_{i=1}^{j} Z_{i}}{i}$$

The effects of H-horizons were assessed using chemical properties, but the effects

of A-horizons were appraised from a series including soil properties, altitude and relief slope. While H-horizon properties depend on the chemical composition of plant litter, A-horizon properties are formed by the combined effect of organic matter and subsoil weathering which can be different along relief exposure (Cools et al. 2014, Lehmann & Kleber 2015, Angst et al. 2021). The function parameters among forest areas were used to estimate the subsoil effect on spruce site suitability.

The parameter reliability at discriminant functions was assessed using separability from the proportion of correctly classifiable stands (Wan et al. 2018).

Results

Representative forest populations were found on four rock types, five relief types and eight types of soil associations (Tab. 1). Three populations in the Western Sudetes, Sázava and Javořice Highlands all occurred on acid plutonites. Similarly, four stand populations occurred on fertile outermost sedimentary rocks. The Křivoklát and karst populations occurred primarily on limestones, while the North Bohemian and Beskidian (West Carpathian) stand pairs were defined as on sandstones. However, the occurrence of stand populations in individual relief types did not follow the division of rock types. The West Sudeten and Sázava populations were both located within indented plateaus, while the Javořice and Beskidian populations were both identified on steep slopes. Between these populations were the Křivoklát and Below-Beskidian populations, both defined as flat highlands (Tab. 1).

Typically, the North Bohemian stands were lowest-lying, while the Beskidian stands were located at the highest altitudes. The broadleaved stands were usually located at higher altitudes, while the spruce stands were at lower altitudes, except for the Below-Beskidian population. Mixed stands were defined as below average in the North Bohemian, West Sudeten, Křivoklát, Javořice, karst and Beskidian populations. The mixed stands in the Sázava and Below-Beskidian areas were

Tab. 1 - Altitudinal ranges (± standard deviation) among forest stand type subpopulations compared to bedrock, relief and main soil series.

Pair	Population	Bedrock	Relief	Soil series	Altitude (m a.s.l.)	Broadleaved (m a.s.l.)	Mixed (m a.s.l.)	Spruce (m a.s.l.)
1	North-Bohemian	Sandstone	Rock city	Arenic Podzols	312 ± 63	324 ± 65	310 ± 66	302 ± 75
2	West-Sudeten	Acid plutonite	Broken plateau	Skeletic Podzols	488 ± 26	501 ± 31	486 ± 24	478 ± 23
3	Křivoklát	Limestone	Highland	Endoeutric Cambisols	463 ± 72	482 ± 83	456 ± 84	453 ± 66
4	Sázava	Acid plutonite	Broken plateau	Haplic Cambisols	460 ± 50	476 ± 49	468 ± 54	437 ± 52
5	Javořice	Acid plutonite	Slope	Dystric Cambisols	583 ± 15	586 ± 5	583 ± 11	580 ± 25
6	Karstic	Limestone	Valley	Rhodi-rendzic Leptosols	424 ± 57	447 ± 71	396 ± 44	429 ± 56
7	Below-Beskidian	Marl flysch	Highland	Stagnic Retisols	353 ± 76	357 ± 78	361 ± 93	341 ± 77
8	Beskidian	Sandstone	Slope	Skeletic Cambisols	647 ± 31	676 ± 26	640 ± 29	626 ± 38

Horizon	Quality	Broadleaved	Mixed	Spruce	Mean	A ₁	E1
Н	pН	4.72 ± 0.94	4.51 ± 1.18	4.25 ± 1.12	4.50 ± 1.09	5.10*	0.72
	CEC	29.75 ± 35.48	28.26 ± 19.23	32.99 ± 42.29	30.34 ± 33.45	18.06*	45.35*
	BS	67.02 ± 27.48	58.15 ± 31.18	50.98 ± 28.56	58.72 ± 29.55	0.21	2.96*
	C _{org}	20.97 ± 5.19	21.32 ± 4.48	22.60 ± 4.89	21.63 ± 4.86	1.61	2.40*
	C _{mic}	1.06 ± 1.04	0.76 ± 0.62	0.68 ± 0.59	0.83 ± 0.79	5.02*	3.38*
	N_{tot}	1.34 ± 0.35	1.33 ± 0.32	1.37 ± 0.38	1.35 ± 0.35	0.17	1.45
	UA	109.81 ± 114.49	92.72 ± 100.34	64.92 ± 79.53	89.15 ± 99.86	4.92*	0.49
	APMEA	418.57 ± 348.05	352.39 ± 252.99	317.51 ± 248.57	362.82 ± 286.97	6.29*	5.15*
	CA	108.51 ± 171.08	84.56 ± 132.78	99.03 ± 150.33	97.37 ± 150.92	9.93*	12.49*
А	Altitude	492.28 ± 140.72	474.94 ± 138.46	455.34 ± 114.07	474.19 ± 131.13	1.71	0.03
	Slope	13.15 ± 8.96	13.83 ± 10.08	12.24 ± 10.65	13.07 ± 9.84	4.76*	1.06
	Sand	34.67 ± 13.29	31.75 ± 17.47	39.68 ± 21.55	35.37 ± 17.88	0.48	0.40
	Silt	34.74 ± 9.36	36.90 ± 10.60	30.73 ± 13.21	34.12 ± 11.35	0.06	0.51
	Clay	3.74 ± 3.08	4.83 ± 5.18	5.24 ± 6.22	4.60 ± 4.99	7.30*	6.11*
	D _d	0.86 ± 0.22	0.79 ± 0.25	0.91 ± 0.23	0.86 ± 0.24	0.59	0.01
	Ds	2.26 ± 0.17	2.25 ± 0.22	2.23 ± 0.24	2.25 ± 0.21	8.83*	13.02*
	WHC	34.47 ± 6.27	33.75 ± 10.55	31.79 ± 8.10	33.33 ± 8.45	1.34	1.30
	Porosity	62.77 ± 8.04	65.81 ± 9.00	58.94 ± 10.14	62.47 ± 9.44	1.47	2.24*
	Aeration	53.19 ± 17.17	56.67 ± 15.66	49.10 ± 17.24	52.95 ± 16.82	2.65*	0.58
	pН	4.34 ± 1.02	4.30 ± 1.03	4.20 ± 1.07	4.28 ± 1.03	8.32*	6.43*
	CEC	16.66 ± 14.23	16.22 ± 11.97	23.89 ± 44.41	18.92 ± 27.73	24.65*	88.93*
	BS	36.97 ± 27.79	40.33 ± 31.00	34.22 ± 26.87	37.17 ± 28.42	5.75*	0.96
	C_{org}	9.27 ± 4.47	8.33 ± 3.99	8.93 ± 4.24	8.84 ± 4.21	3.41*	0.52
	C _{mic}	0.26 ± 0.26	0.21 ± 0.21	0.21 ± 0.31	0.23 ± 0.26	7.79*	7.85*
	N _{tot}	0.53 ± 0.28	0.47 ± 0.25	0.49 ± 0.39	0.50 ± 0.31	8.46*	12.27*
	UA	52.33 ± 72.30	40.06 ± 51.65	31.13 ± 62.22	41.17 ± 62.58	12.87*	22.09*
	APMEA	164.33 ± 97.79	153.15 ± 111.88	135.57 ± 106.68	151.02 ± 105.17	7.82*	26.88*
	CA	42.76 ± 66.85	38.88 ± 57.86	32.58 ± 46.15	38.07 ± 57.13	11.57*	63.51*

highly above average. The highest-lying mixed stand was located in the Below-Beskidian area, while the lowest-lying mixed stand was in the Moravian Karst. At the same time, the broadleaved and mixed stands tended to have a higher relief slope than spruce stands, although the highest slope occurred in the mixed stands.

The representative forest stands covered twenty-seven soil groups in thirteen series. Nevertheless, only the Cambisols (59.4%) and Leptosols (16.7%) included more than

Tab. 3 - Separability between soil properties in the humus (H-) and A-horizons of submountain spruce population and forest stand types.

Discriminant	Variable	н	Α
Population	North-Bohemian	66.67	100.00
	West-Sudeten	58.33	100.00
	Křivoklát	50.00	75.00
	Sázava	58.33	72.73
	Javořice	75.00	91.67
	Karstic	58.33	75.00
	Below-Beskidian	41.67	66.67
	Beskidian	50.00	100.00
	Total	57.29	85.26
Stand type	Broadleaved	46.88	56.25
	Mixed	62.50	62.50
	Spruce	34.38	51.61
	Total	47.92	56.84

75% of the occurring soil groups. Similar to Leptosols, Podzols were found under 13.5% of forest stands, while Luvisols (4.2%) and Retisols (5.2%) together did not cover even 10% of the forest stands. Global soil series indicated Podzols as the predominant occurrence in the North Bohemian and West Sudeten populations, while Cambisols were divided into the Křivoklát/Sázava/Javořice populations and the Beskidian population. This division was mainly caused by the occurrences of Retisols and Leptosols on the border between the Bohemian Massif and the Outer Carpathian Depressions.

The soil properties formed an antagonistic value series from the broadleaved to spruce stands. While ascending values of soil properties clearly differed between Hand A-horizons in broadleaved and spruce stands, the descending values were relatively similar. Physico-chemical properties and enzymatic activities showed the highest departure from normal distribution of data. In contrast, altitude, coarse-particle contents in topsoil horizons and organic matter at surface humus preserved data normality (Tab. 2). Broadleaved stands were characterized by the highest levels of soil acidity, BS, C_{mic} and enzyme activities in surface humus. A-horizons under the broadleaved stands were typical by localization at the highest altitudes, the greatest D_s , pH and acid phosphomonoesterase (APMEA) and catalase (CA) activities. In contrast, spruce humus was characterized by high contents of carbon, nitrogen and cation exchange capacity. Similarly, the Ahorizons under spruce stands were characterized by the greatest contents of sand, clay, D_{ch} CEC and WHC.

The lowest values of humus CEC, N_{tot} and CA in mixed stands disrupted the unilateral arrangement of soil property values in proportion to the representation of broad-leaved trees. The A-horizons under mixed stands were characterized by the lowest contents of sand, D_d , CEC, carbon, nitrogen and urease activity (UA). In contrast, the mixed stands were located on the steepest slopes with the highest silt contents and greatest porosity, aeration and base saturation. Broadleaved stands were characterized by high D_s and WHC and by high contents of carbon, nitrogen and enzyme activities in A-horizons.

Soil horizon properties tended to differ more due to subsoil than tree species composition. The soil properties of A-horizons indicated the suitability of spruce sites much more reliably than humus properties. Individual forest populations were also more dissimilar to each other than pure spruce or broadleaved types. The broadleaved and mixed forest stands differed from each other more than from spruce stands, while soil properties in mixed stands appeared to be the most distinct (Tab. 3). Simultaneously, the distinctness of mixed stands was similar in both organic and A-horizons. All forest populations had soil properties distributed along acidic sites above 500 m a.s.l. and nutrient-rich sites below 500 m a.s.l. (Fig. 2). Variances of covariances confirmed that departure from data normality of soil properties did not reduce discriminant function reliability. The covariance homogeneity corresponded with increasing subsoil effects on soil property distributions (Tab. 4).

The subsoil divided parameter directions at discriminant functions between stand types. The broadleaved stands were characterized by the highest number of positively directional parameters. Altitude, hydrophysical bulk and specific densities, water-holding capacity, porosity and aeration, pH, C_{mic}, N_{tot} and enzyme activities covered 59% of the properties evaluated. The mixed stands displayed positive directionality in 53% of soil properties, and 47% displayed negative directionality. The spruce stands were characterized by positive directionality in just 18% of soil properties, while 82% were negative. The parameters of slope, granularity, D_d, WHC, porosity, aeration, base saturation, $N_{\mbox{\tiny tot}}$ and APMEA directly specified sites of the mixed stands, while spruce sites were specified using only the positive directionality of particle size, cat-

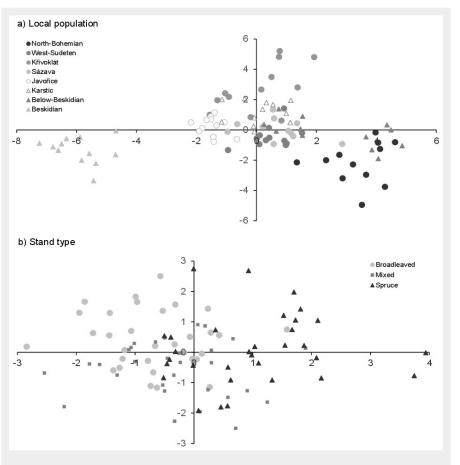


Fig. 2 - Linear discriminant analysis of localized (a) and typified (b) forest stand populations.

ion exchange capacity and C_{org} . Mixed stands were characterized by the highest proportion of equally directional soil property parameters. Only slope and BS were similarly directional between spruce and broadleaved stands. Altitude, particle size, D_s , pH, C_{mic} and urease and catalase activities were equally directional between mixed and spruce stands, while D_d , WHC, porosity, aeration, CEC, C_{org} , N_{tot} and AP-MEA were equally directional between mixed and broadleaved stands (Tab. 5).

Discussion

The properties of soil A-horizons in the Central European submountain localities distinguished sites suitable for Norway spruce (*P. abies*) cultivation outside of the species vegetation tier; this method is a tool for assessing adaptations in forest tree species composition to environmental change.

Sustainable forest adaptation to environmental change is generally based on closeto-natural management of mixed stands.

Tab. 4 - Means \pm standard deviations in covariance matrices for soil properties in the humus (H-) and A-horizons of submountain spruce populations and forest stand types. For further detail information about covariance, see Tab. S2 and Tab. S4 in Supplementary material.

Discriminant	Variable	Н	Α
Population	North-Bohemian	-14,469 ± 63,248	970 ± 18,117
	West-Sudeten	34,213 ± 15,2452	-363 ± 8,918
	Křivoklát	34,024 ± 159,074	406 ± 11,181
	Sázava	-45,314 ± 192,705	-336 ± 4,101
	Javořice	-1,469 ± 20,198	690 ± 7,559
	Karstic	-34,939 ± 287,003	-446 ± 19,380
	Below-Beskidian	-30,290 ± 130,634	-436 ± 5,872
	Beskidian	-10,150 ± 131,809	32 ± 4,626
Stand type	Broadleaved	-46,306 ± 186,331	-549 ± 6,435
	Mixed	-13,722 ± 71,891	-578 ± 10,680
	Spruce	-21,300 ± 117,299	859 ± 5,785

Tab. 5 - Function parameters among forest stand type populations in relation to discriminative semisums. For the definitions of variables, see Tab. 2.

Function	Variable	Broadleaved	Mixed	Spruce
Parameter	Altitude	0.32	-0.02	-0.32
	Slope	-0.09	0.37	-0.19
	Sand	-1.20	0.53	0.77
	Silt	-0.59	0.56	0.08
	Clay	-1.11	0.09	1.09
	D _d	0.08	0.53	-0.54
	D _s	0.48	-0.09	-0.39
	WHC	0.09	0.06	-0.16
	Porosity	0.14	0.88	-0.94
	Aeration	0.02	0.20	-0.24
	pН	0.51	-0.38	-0.13
	CEC	-0.67	-0.34	0.97
	BS	-0.47	0.64	-0.11
	C _{org}	-0.01	-0.37	0.40
	C _{mic}	0.26	-0.23	-0.03
	N _{tot}	0.68	0.40	-1.06
	UA	0.59	-0.03	-0.63
	APMEA	0.03	0.02	-0.05
	CA	0.21	-0.15	-0.09
	Interception	-1.40	-1.33	-1.61
Stand	Broadleaved	-0.77	-0.84	-0.66
	Mixed	-0.84	-0.91	-0.74
	Spruce	-0.66	-0.91	-0.56

The close-to-nature cultivation of mixed forest stands protects both biodiversity and wood production stability (Diaci et al. 2011). However, representative mixed forest stands were found to affect soil properties less than the locality of each tree population. Locality significantly affected soil properties more through altitude than through geographical distance. The sites of the submountain spruce populations varied along a gradient of nutrient-rich soils at < 500 m a.s.l. to acidic soils between 500-700 m a.s.l. Nevertheless, soil properties in mixed forest stands were more similar to those in spruce stands than to those in broadleaved stands, which corresponds with assumptions of a wider presence of admixed spruce at submountain altitudes (Klimo et al. 2000, Cvrčková et al. 2011, Vacek et al. 2017). Soil property differentials between mixed and broadleaved stands, being inside the same soil series or forest area or under the same dominant broadleaved species, are likely to be the consequence of past disturbances in the ecosystem structure (Klimo et al. 2006, Vavříček et al. 2007, Novotny et al. 2016).

Discriminant analysis divided the forest stands into three clusters comprising Beskidian populations, North Bohemian-Below-Beskidian and Czech-Moravian populations, including karst and highland populations. Beskidian stands were located on sandstones at > 607 m a.s.l., while North Bohemian-Below-Beskidian stands on sandstones to marl flysch at 222-469 m a.s.l. The Czech-Moravian cluster formed the boundary between two extremely occurring forest populations in the altitudinal range of 344-601 m a.s.l. on contrasting plutonites and limestones. The A-horizons in mixed forest stands were the least sandy with low D_d , cation exchange capacity, C_{org} , and N_{tot} and the lowest urease activity. On the other hand, they tended to be steepest and had the highest silt contents, porosity, aeration and base saturation. Mixed and spruce stands were characterized by similar soil particle size, D_s, pH, C_{mic} and urease as well as catalase activity. Although soil pH, C_{mic}, UA and CA are influenced by the transformation of tree species composition, the correlations with particle size and D_s suggests the dominant effect of the parent substrate (Vavříček et al. 2007). In such cases, organic substances are stabilized by mineral particles from the parent substrate, allowing maintenance of biochemical activity despite disruption of the original forest structure (Angst et al. 2021).

Soil particle size, specific density, pH, C_{mic} , UA and CA defined optimal soil conditions for the occurrence of submountain Norway spruce. The margins of submountain spruce sites were represented by average WHC > 34%, above-average APMEA > 151 µg h⁻¹, soil porosity > 63% and aeration > 53%, but below-average D_d < 0.86 g cm⁻³, CEC < 18 cmol⁺ kg⁻¹, C_{org}< 9% and N_{tot}< 0.5%. The indicative A-horizon properties suggested that optimization of forest tree species composition is, on the one hand, inevitably related to the protection of soil functions and, on the other hand, is also related to protection of local tree species population. The urease and phosphatase activities involved in the decomposition of nitrogenous and phosphorus compounds are particularly indicative of unique natural complexes of plant growth conditions (Adetunji et al. 2017). The soil environment provides robust bioindicators of forest growth, transformation and filtration ecosystem functions. At the same time, landscape transformations and climate change threaten soil functions to the point of ecosystem collapse (Margono et al. 2014). Fundamental pro-growth soil functions are triggered by symbiotic and commensal microorganisms. Soil microorganisms enzymatically decompose organic matter into nutrients that they provide to plants (Schloter et al. 2018). Nonetheless, the soil group and land use affect the abilities of plants and microorganisms to stabilize soil organic matter.

Access to phosphorus is mostly conditioned by acceptable forms bound at soil organic matter (Rejšek 1991). In addition to the total organic matter content, the phosphorus release from dead organic matter depends on soil moisture and, less so, on the content of aluminum oxides. Aluminum compounds reduce microbial activity and subsequent mineralization efficiency and thus support soil organic matter stabilization (Achat et al. 2012). In Chernozems and Luvisols, suitable conditions for microbial activity are reflected in the high proportion of microbial components in stabilized soil organic matter, while less suitable conditions in Cambisols or Podzols are characterized by a higher proportion of plant litter (Angst et al. 2021). In our study, the soil environmental effects on enzymatic activity were also evident through clustering of forest stand populations between more suitable nutrient-rich sites and less suitable acidic sites.

Our comparison of spruce populations in Czech Republic has shown that their ability to protect soil functioning is associated with both naturalness and preservation of ecosystem diversity. The transformation to managed forests has significantly affected the spruce gene pool (Funda et al. 2009). Norway spruce was planted outside its natural sites, particularly far from the Central European population. Therefore, preserved local natural spruce stands are essential for the restoration of forest natural gene pools to support adaptation to climate change (Jansen et al. 2017). However, spruce genetic diversity in the territory of the Czech Republic is not completely reflected by the distribution of submountain sites. Mountain and submountain spruce populations are not genetically different (Cvrčková et al. 2011). Nevertheless, natural spruce populations tend to be more genetically diverse than planted stands. The magnitude of natural genetic differences roughly corresponds to the geographical distance between native spruce populations (Čáp et al. 2017). The geographical dependence between different spruce genetic diversity and suitable sites was maintained, particularly in the instance of Bohemian occurrences. In contrast, this geographical dependence was disregarded alongside borders of the CR between the nearby North Bohemian and West Sudeten populations and between the Below-Beskidian and Beskidian populations. Despite this, the indication of forest naturalness through site characteristics seems to be applicable both for threat assessment and for defining sustainable planting of Norway spruce.

Conclusion

The correlations of the soil particle size and specific density with biochemical properties indicated suitable conditions for mixed occurrence of Norway spruce (P. abies) in the Central European submountain forests. The limits of the submountain spruce population were located along above-average soil acid phosphomonoesterase activity, porosity and aeration at below-average soil bulk density, cation exchange capacity and Corg and Ntot contents. The suitable submountain spruce sites were divided between nutrient-rich soils at < 500 m a.s.l. and acidic soils at altitudes of 500-700 m a.s.l. in clusters comprising the Bohemian highlands, North Bohemian rock cities and the Outer Western Carpathians. The applied discriminant analysis of soil hydrophysics, physical chemistry and biochemistry was proven to be a useful tool for defining naturalness as well as forest threats.

Acknowledgements

The presented study has been supported by the project LDF_TP_2021006 of the Internal Grant Agency of Mendel University in Brno, Czech Republic.

References

- Achat DL, Augusto L, Bakker MR, Gallet-Budynek A, Morel C (2012). Microbial processes controlling P availability in forest spodosols as affected by soil depth and soil properties. Soil Biology and Biochemistry 44: 39-48. - doi: 10.1016/j.soil bio.2011.09.007
- Adetunji AT, Lewu FB, Mulidzi R, Ncube B (2017). The biological activities of β -glucosidase, phosphatase and urease as soil quality indicators: a review. Journal of soil science and plant nutrition 17: 794-807. doi: 10.4067/S0718-95162017 000300018
- Alef K, Nannipieri P (1995). Catalase activity. In: "Methods in Applied Soil Microbiology and Biochemistry" (Alef K, Nannipieri P eds). Academic Press, London - San Diego - New York - Boston -Sydney - Tokyo - Toronto, pp. 362-363.
- Angst G, Mueller K, Nierob KG, Simpson MJ (2021). Plant- or microbial-derived? A review on

the molecular composition of stabilized soil organic matter. Soil Biology and Biochemistry 156: 108189. - doi: 10.1016/j.soilbio.2021.108189 Berger TW, Hager H (2000). Physical top soil properties in pure stands of Norway spruce (*Picea abies*) and mixed species stands in Austria. Forest Ecology and Management 136: 159-172. - doi: 10.1016/S0378-1127(99)00286-8

- Bonifacio E, Caimi A, Falsone G, Trofimov SY, Zanini E, Godbold DL (2008). Soil properties under Norway spruce dominated and mixed broadleaf forests of the Southern Taiga. Plant and Soil 208: 149-159. - doi: 10.1007/s11104-008-9615-3
- Børja I, Svetlík J, Nadezhdin V, Cermák J, Rosner S, Nadezhdina N (2013). Sap flow dynamics as a diagnostic tool in Norway spruce. Acta Horticulturae 991: 31-36. - doi: 10.17660/ActaHortic. 2013.991.3
- Burt R (2004). Soil survey laboratory methods manual. Soil Survey Investigations Report, USDA Natural Resources Conservation Service, Lincoln, NE, USA, vol. 42, pp. 700.
- Čáp J, Novotný P, Cvrčková H, Máchová P, Fulín M, Frýdl J, Dostál J, Buriánek V, Beran F, Lefnar R, Poláková L, Malá J (2017). Genetic characterization of important regional populations of Norway spruce in the Czech Republic. Lesnický Pruvodce 2/2017, pp. 42.
- Caudullo G, Tinner W, De Rigo D (2016). *Picea abies* in Europe: distribution, habitat, usage and threats. In: "European Atlas of Forest Tree Species" (San-Miguel-Ayanz J, de Rigo D, Caudullo G, Houston Durrant T, Mauri A eds). European Commission, Luxembourg, pp. 114-116. [online] URL: http://boris.unibe.ch/80794/1/Picea_abies. pdf
- Cools N, Vesterdal L, De Vos B, Vanguelova E, Hansen K (2014). Tree species is the major factor explaining C:N ratios in European forest soils. Forest Ecology and Management 311: 3-16. - doi: 10.1016/j.foreco.2013.06.047
- Culek M (2013). Biogeographical provinces, subprovinces and bioregions of the Czech Republic. Journal of Landscape Ecology 6: 5-16. - doi: 10.2478/v10285-012-0065-5
- Cvrčková H, Máchová P, Dostál J, Malá J (2011). Studying of genetic variability of Norway spruce hurst ecotype by RAPD. Reports of Forestry Research 56: 137-143. [online] URL: http://www.cabdirect.org/cabdirect/abstract/2 0143000586
- Diaci J, Kerr G, O'Hara K (2011). Twenty-first century forestry: integrating ecologically based, uneven-aged silviculture with increased demands on forests. Forestry 84: 463-465. - doi: 10.1093/forestry/cpro53
- Dillon WR, Goldstein M (1984). Multivariate analysis: methods and applications. Wiley, New York, pp. 587. [online] URL: http://lib.ugent.be/ catalog/rugo1:000081114
- Ďursky J, Mindáš J, Miková A (2006). Regional analysis of climate change impact on Norway spruce (*Picea abies* L. Karst) growth in Slovak mountain forests. Journal of Forest Science 51: 306-315. - doi: 10.17221/4512-JFS
- Ehrlich PR, Mooney HA (2018). Extinction, substitution, and ecosystem services. BioScience 33: 248-254. - doi: 10.2307/1309037
- Funda T, Lstiburek M, Lachout P, Klápšte J, El-Kassaby YA (2009). Optimization of combined

genetic gain and diversity for collection and deployment of seed orchard crops. Tree Genetics and Genomes 5: 583-593. - doi: 10.1007/s11295-009-0211-3

- Grodzki W, Turčáni M, Jakuš R, Hlásny T, Raši R, McManus ML (2010). Bark beetles in the Tatra Mountains. International research 1998-2005 an overview. Folia Forestalia Polonica Series A -Forestry 52: 114-130. [online] URL: http://biblio tekanauki.pl/articles/38438.pdf
- Grüneberg E, Ziche D, Wellbrock N (2014). Organic carbon stock and sequestration rates of forest soils in Germany. Global Change Biology 20: 2644-2662. - doi: 10.1111/gcb.12558
- Guevara M, Vargas R (2019). Downscaling satellite soil moisture using geomorphometry and machine learning. PLoS One 14: e0219639. - doi: 10.1371/journal.pone.0219639
- Hlásny T, Marušák R, Novák J, Barka I, Cihák T, Slodičák M (2016). Adaptation of forest management in spruce forests of the Czech Republic to climate change with emphasize on forest production. Lesnický Pruvodce 15/2016, pp. 59.
- Horáček M, Holuša O, Samec P (2011). Prubeh hranice Polonské a Západokarpatské biogeografické podprovincie na území Ceské republiky [Line of border of the Polonic and West-Carpathian biogeographical subprovinces in the Czech Republic]. Acta Musei Beskidensis 3: 17-31.
- Horn PS, Pesce AJ, Copeland BE (1998). A robust approach to reference interval estimation and evaluation. Clinical Chemistry 44: 622-631. - doi: 10.1093/clinchem/44.3.622
- Jansen S, Konrad H, Geburek T (2017). The extent of historic translocation of Norway spruce forest reproductive material in Europe. Annals of Forest Science 74: 56. - doi: 10.1007/s13595-017-0644-z
- Kandeler E, Gerber H (1988). Short-term assay of soil urease activity using colorimetric determination of ammonium. Biology and Fertility of Soils 6: 68-72. - doi: 10.1007/BF00257924
- Klimo E, Hager H, Kulhavy J (2000). Spruce monocultures in Central Europe - problems and prospects. EFI Proceedings 33: 5-9. [online] URL: http://www.researchgate.net/publication/2856 38409
- Klimo E, Materna J, Lochman V, Kulhavy J (2006). Forest soil acidification in the Czech Republic. Journal of Forest Science 52: 14-22. - doi: 10.17221/10155-JFS
- Lehmann J, Kleber M (2015). The contentious nature of soil organic matter. Nature 528: 60-68. doi: 10.1038/nature16069
- MACR (2020). Information on forest and forestry in the Czech Republic by 2019. Ministry of Agriculture of the Czech Republic - MACR, Prague, Czech Republic, pp. 124.
- Margono BA, Potapov PV, Turubanova S, Stolle F, Hansen MC (2014). Primary forest cover loss in Indonesia over 2000-2012. Nature Climate Change 4: 730-735. doi: 10.1038/nclimate2277
- Novotny R, Buriánek V, Šrámek V, Hunová I, Skorepová I, Zapletal M, Lomsky B (2016). Nitrogen deposition and its impact on forest ecosystems in the Czech Republic - Change in soil chemistry and ground vegetation. iForest 10: 48-54. - doi: 10.3832/ifor1847-009
- Perko D, Hrvatin M, Ciglič RA (2015). Methodology for natural landscape typification of Slove-

nia. Acta Geographica Slovenica 55: 235-270. doi: 10.3986/AGS.1938

- Puhe J, Ulrich B (2001). Global climate change and human impacts on forest ecosystems: postglacial development, present situation, and future trends in Central Europe. Springer-Verlag, Berlin, Heidelberg, Germany, pp. 592.
- Rametsteiner E, Sotirov M (2015). Overall policies, institutions and instruments for sustainable forest management. In: "State of Europe's Forests 2015". FAO-MCPFE EFI, Madrid, Spain, pp. 39-64. [online] URL: http://www.research gate.net/publication/288653615
- Reininger D, Fiala P, Samek T (2011). Acidification of forest soil in the Hrubý Jeseník region. Soil and Water Research 6: 83-90. - doi: 10.17221/31/ 2010-SWR
- Rejšek K (1991). Acid phosphomonoesterase activity of ectomycorrhizal roots in Norway spruce pure stands exposed to pollution. Soil Biology and Biochemistry 23: 667-671. - doi: 10.1016/0038-0717(91)90081-T
- Salazar S, Sánchez LE, Alvarez J, Valverde A, Galindo P, Igual JM, Peix A, Santa-Regina I (2011). Correlation among soil enzyme activities under different forest system management practices. Ecological Engineering 37: 1123-1131. doi: 10.1016/j.ecoleng.2011.02.007
- Samec P, Volánek J, Bajer A (2021). Indication of natural boreo-continental pine sites through discrimination analysis of the soil biochemical and water-holding properties. Ekológia 40: 25-36. - doi: 10.2478/eko-2021-0004
- Schloter M, Nannipieri P, Sørensen SJ, Van Elsas JD (2018). Microbial indicators for soil quality.

Biology and Fertility of Soils 54: 1-10. - doi: 10.10 07/s00374-017-1248-3

- Sedláček J, Janderková J, Sefrna L (2009). Soil associations. 1:500.000. In: "Landscape Atlas of the Czech Republic" (Hrčianová T, Mackovčin P, Zvara I eds). Ministry of Environment, The Silva Tarouca Research Institute for Landscape and Ornamental Gardering, Prague, Czech Republic, pp. 134-135.
- Tollefsrud MM, Kissling R, Gugerli F, Johnsen O, Skroppa T, Cheddadi R, Van Der Knaap WO, Latalowa M, Terhürne-Berson R, Litt T, Geburek T, Brochmann C, Sperisen C (2008). Genetic consequences of glacial survival and postglacial colonization in Norway spruce: combined analysis of mitochondrial DNA and fossil pollen. Molecular Ecology 17: 4134-4150. - doi: 10.1111/j. 1365-294X.2008.03893.x
- Uroz S, Oger P, Tisserand E, Cébron A, Turpault M-P, Buée M, De Boer W, Leveau JHJ, Frey-Klett P (2016). Specific impacts of beech and Norway spruce on the structure and diversity of the rhizosphere and soil microbial communities. Scientific Reports 6 (1): 305. - doi: 10.1038/ srep27756
- Vacek S, Cerny T, Vacek Z, Podrázsky V, Mikeska M, Králíček I (2017). Long-term changes in vegetation and site conditions in beech and spruce forests of lower mountain ranges of Central Europe. Forest Ecology and Management 398: 75-90. - doi: 10.1016/j.foreco.2017.05.001
- Vance ED, Brookes PC, Jenkinson DS (1987). An extraction method for measuring soil microbial biomass C. Soil Biology and Biochemistry 19: 703-707. - doi: 10.1016/0038-0717(87)90052-6

- Vavříček D, Samec P, Simková P, Formánek P (2007). The soil environment and biological activity in the forest soils of the mountain area national natural reservation Certuv mlýn, Moravian-Silesian Beskids. Beskydy 20: 109-116. [online] URL: http://www.researchgate.net/publica tion/307937336
- Wan H, Wang H, Guo G, Wei X (2018). Separability-oriented subclass discriminant analysis. IEEE Transactions on Pattern Analysis and Machine Intelligence 40: 409-422. - doi: 10.1109/TPAMI. 2017.2672557
- Zahir ZA, Malik MAR, Arshad M (2001). Soil enzymes research: a review. OnLine Journal of Biological Sciences 1: 299-307. - doi: 10.3923/jbs. 2001.299.307

Supplementary Material

Tab. S1 - Covariances between humuschemical properties in compared foreststand types.

- Tab. S2-Covariancesbetweentop-soilproperties in compared forest stand types.
- **Tab. S3** Covariances between humus chemical properties in compared spruce populations.
- **Tab. S4** Covariances between top-soil properties in compared forest stand types.

Link: Samec_4262@supploo1.pdf