

Stand structure and regeneration of *Cedrus libani* (A. Rich) in Tannourine Cedar Forest Reserve (Lebanon) affected by cedar webspinning sawfly (*Cephalcia tannourinensis*, Hymenoptera: Pamphiliidae)

Sarita Bassil ⁽¹⁾, Salim Kattar ⁽¹⁾, Rafael M Navarro-Cerrillo ⁽²⁾, Miguel A Navarrete Poyatos ⁽³⁾, Nabil Nemer ⁽⁴⁻⁵⁾, Guillermo Palacios Rodríguez ⁽³⁾

Introduction

Forest structure is the description of the forest composition and the spatial distribution of different species with various shapes, sizes, ages and abundance (McElhinny et al. 2005). A cause-effect relationship exists between forest structure and the surrounding environment. Forest structure and composition are affected by environmental gradients, climatic conditions (temperature, moister, heat, etc.) and topographic variables (elevation gradients, The analysis of forest structure is a useful tool to understand stand biodiversity characterizing forest ecosystems, and could help in suggesting appropriate management plans. Cedar forests in Lebanon are remnant patches that survived past human activities but are still threatened by other different anthropogenic and natural disturbances. Among these threats, the cedar web-spinning sawfly (Cephalcia tannourinensis) discovered in Tannourine Cedar Forest Nature Reserve in 1997, which is able to cause the death of trees. The aim of this study is to investigate the impact of this pest on the stand structure and regeneration of Cedrus libani in Tannourine Cedar Forest Nature Reserve located in North Lebanon. The dependence of stand structural attributes (diameter at breast height, total height and basal area) on the presence of infestation by the cedar web-spinning sawfly was identified using the Student's ttest. The Ripley's K(d) function was used to analyse the spatial pattern of cedar stands. In addition, the diameter, the vertical structure and the crown projection were characterized using the Weibull function and graphic representations. The results showed that stand structure and regeneration are significantly different between infested and non-infested stands. The cedar of Lebanon remains as the dominant species, with abundant young individuals and a good regeneration status (c = 1.0). The analysis of the spatial pattern showed a positive spatial relationship between mature Lebanese cedar trees as well as between mature and juvenile cedars, with a bigger aggregation in infested plots (6 to 10 meters) than in non-infested quadrates (2 to 7 meters), reflecting the impact of the cedar web-spinning sawfly on the stand structure and regeneration of Cedrus libani stands.

Keywords: Cedrus libani, Stand Dynamic, Pest Damage, Spatial Pattern, Vertical Structure, Cephalcia tannourinensis

altitude, latitude, and slope – Poage & Tappeiner 2005, Wang et al. 2006). In addition to that, they are influenced by disturbances (windstorms, wild fires, air pollution, etc.) and local environment features (Wang et al. 2006, Ladjal et al. 2007, González-Tagle et al. 2008). Human activities, like forest products extraction, grazing, infrastructure development, or tree cutting, also alter and change the structure and the composition of forest ecosystems (McElhinny et al. 2005, Jayapal et al. 2009).

Furthermore, forest structure components represent an important factor influencing stand biodiversity, habitat suitability, niche diversification, distribution and mobility of living biota and wildlife, as well as other dynamic ecological processes and functions within a forest, such as germination and growth of other plants, fire behaviour, stand productivity and stand dynamics (Kint et al. 2004, Frazer et al. 2005, Faria et al. 2009). Therefore, forest structure represents a major element in forestry and for-

(1) Lebanese University, Faculty of Agricultural and Veterinary Sciences, Dekwaneh, Beirut (Lebanon); (2) Department of Forestry, Faculty of Agricultural and Forestry, Dendrodat Lab, University of Córdoba (Spain); (3) Center for Applied Research in Agroforestry Development (IDAF), University of Córdoba (Spain); (4) Department of Agricultural Sciences, Faculty of Agricultural and Food Sciences, Holy Spirit University of Kaslik, Jounieh (Lebanon); (5) Tannourine Cedar Forest Nature Reserve, Scientific Coordinator, Tannourine El Fawka (Lebanon)

@ Salim Kattar (kattar.salim@gmail.com)

Received: May 25, 2017 - Accepted: Jan 12, 2018

Citation: Bassil S, Kattar S, Navarro-Cerrillo RM, Navarrete Poyatos MA, Nemer N, Palacios Rodríguez G (2018). Stand structure and regeneration of *Cedrus libani* (A. Rich) in Tannourine Cedar Forest Reserve (Lebanon) affected by cedar web-spinning sawfly (*Cephalcia tannourinensis*, Hymenoptera: Pamphiliidae). iForest 11: 300-307. - doi: 10.3832/ifor2502-011 [online 2018-04-13]

Communicated by: Susanna Nocentini

The cedar of Lebanon (Cedrus libani A. Rich) is one of four species found in genus Cedrus (Boydak 2003, Sattout & Nemer 2008). The cedar of Lebanon is a drought resistant and light demanding species, but it is also capable of surviving in partial shade conditions at a young age. Moreover, it can grow old (over 1000 years) and reach impressive sizes and appearances (El-Hanna et al. 1999, Boydak 2003). The genus Cedrus is endemic or sub-endemic to the Mediterranean basin (SETS 2007), and cedar forests are naturally distributed in Syria, Lebanon and Turkey (Sattout & Nemer 2008). Unfortunately, the continued historical human activities such as grazing, cutting, burning, urbanizing etc. have caused the degradation of the Lebanese cedar forests throughout the world (SETS 2007). Today, C. libani is listed in The World Conservation Union Red List among the low-risk and nearly threatened species (ECODIT 2009). Therefore, it is important to conserve this species for its historical, cultural, aesthetic, scientific and economic reasons (Boydak 2003, SETS 2007). In Lebanon, cedar forests cover some relict forest patches that survived anthropogenic activities over thousands of years. They are mainly distributed on the western slope of the Mount Lebanon chains, in the mountainous Mediterranean bioclimatic zone, at altitudes ranging between 1400 and 2000 m a.s.l., with a southernmost limit in Al-Shouf Cedar Reserve (El-Hanna et al. 1999, Sattout & Nemer 2008). The cedar of Lebanon is found in mixed stands with other tree species (Juniperus excelsa M. Bieb, Quercus calliprinos Webb, Q. infectoria Oliv.), but the majority of its remnant forests consist of pure cedar stands sheltering sporadic tree species such as Cilician fir (Abies cilica Antoine et Kotschy, Carrière 1855), wild apple (Malus sylvestris Miller.), maple (Acer hermoneum Bornm & Schwer), oak and juniper (Sattout & Nemer 2008). Recently, the Lebanese cedar forests are threatened by a new insect, the cedar webspinning sawfly (Cephalcia tannourinensis Chevin). It was first discovered in 1997 in the Tannourine Cedars Forest Nature Reserve (TCFNR) which is one of the largest cedar forests in Lebanon. The larvae of this insect feeds on the needles of cedar trees and causes their defoliation, which may lead to the death of trees in case of severe infestation (Nemer 2008). Based on the life cycle of this insect, the adults emerge and fly between mid-April and mid-June and lay their eggs on the new needle buds of the cedar trees. Then, the eggs hatch, the larvae pass through three instars during the months of June and July before hibernat-

ing in the soil. While developing, the larvae feed on the needles of the new cedar buds (SETS 2007, Nemer et al. 2007). The feeding of the larvae on the new shoots during spring and early summer infers the severity of the damage that is done by the cedar web-spinning sawflyand its potential impact on the cedar growth.

The aim of this study consists of a standbased assessment of structural attributes and the dynamics of the tree regeneration of Cedrus libani in TCFNR in relation to the cedar web-spinning sawfly infestation. This objective was fulfilled by: (i) quantifying the present composition and structure of the forests, based on diameter distribution and regeneration of trees population of cedar forests in Central Lebanon; (ii) evaluating the impact of Cephalcia tannourinensis on the regeneration and growth of cedar trees; and (iii) characterizing the spatial pattern of Cedrus libani forests in undisturbed and disturbed stands caused by Cephalcia tannourinensis. The results of this study will improve our understanding of the dynamics of C. libani forests in Lebanon based on a comprehensive understanding of the structures and regeneration processes in stands affected by Cephalcia tannourinensis.

Materials and methods

Study area

This study was carried out in the Tannourine Cedar Forest Nature Reserve (TCFNR), which was created by the Lebanese Ministry of Environment under the Law no. 9 on February 1999 (SETS 2007, Mitri & El Hajj 2008, ECODIT 2009). The reserve is located in the Caza of Batroun (North Lebanon) and it constitutes a part of Tannourine-Hadath El-Jebbeh protected area, the largest cedar forest in Lebanon (FAO 2003, Sattout & Nemer 2008). Annual precipitation averaged between 1000 and 1200 mm, with scarce precipitations between June and August, resulting in latesummer drought. Snow cover usually lasts 15-30 days between November and March, and the average temperature registered in January is 3 °C, while in August the minimum average temperature registered is 18 °C. The TCFNR is located on calcareous, sandy and volcanic soils and spreads over an area of 1.5 km² on the north-eastern and south-western slopes, at altitudes ranging between 1300 and 1900 m a.s.l., the latitude varying between 34° 12' and 34° 15' and the longitude between 35° 54' and 35° 56' (SETS 2007, ECODIT 2009). It is considered as one of the remnant patches of the old cedar forest. The cedar of Lebanon is the main and dominant species, with 90% relative density in TCNFR (Mitri & El Hajj 2008). Besides the cedar trees, the forest contains sporadic trees, shrubs and herbs species, such as Juniperus excelsa, J. oxicedrus L., Cupressus sempervirens L. Ouercus calliprinos, Q. infectoria Q. cerris L, Q. cedrorum Ky., Q. brantii Lindl., Berberis libanotica

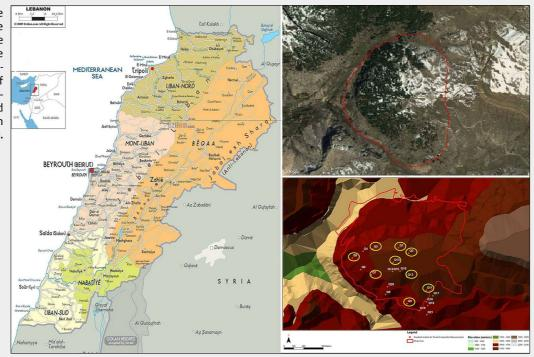
Ehrenb, Prunus ursina Ky., and Pirus syriaca Boiss (SETS 2007). The reserve is one of the richest forests in biodiversity in the region: two hundred and twenty-nine plant species were inventoried therein, and twenty-five of these species are endemic and constitute more than 50% of the total endemic plant species identified in Lebanon (FAO 2003).

Data collection

The web-spinning sawfly impacts on the forests in TCFNR are spatially heterogeneous. In 1999, the infestation of the Tannourine Hadath el Jebbeh cedar forest reached a very high level and it was spreading and threatening the surrounding cedar forests in Lebanon. Consequently, aerial treatments with the insect growth regulator diflubenzuron (Dimilin SC 48® mixed with the oil adjuvant, Citrole) were carried out between 1999 and 2004, and resulted in considerable suppression of the cedar web-spinning sawfly population (Nemer et al. 2007, Sattout & Nemer 2008). Following the outbreak in 1999, the adult density of web-spinning sawfly was assessed on a yearly basis using yellow sticky traps. The procedure consisted of a weekly recording of the number of sawfly adults caught on ten 20 × 20 cm² yellow sticky traps distributed in the forest between the end of April and the end of June. The population of the insect was estimated in each location by calculating the cumulative average of the yellow traps during the catching period. Based on this evaluation of the insect population, six 20 \times 20 m² square plots with Cephalcia infestation and three 20 \times 20 m² square plots with no infestation were established throughout the reserve. In addition to the level of infestation by Cephalcia, the nine plots were selected based on the following criteria: (i) at least ten adult trees were present; (ii) the forest patch in which the stand was located was dominated by cedar trees; and (iii) the site was accessible (Fig. 1). A full inventory of the nine plots was completed during the summer of 2011. All trees were projected on settled Cartesian axes and their spatial coordinates (x,y) were recorded. Along with the species identification, diameter at breast height (DBH, in cm) and height (in m, using a hypsometer) of all trees greater than 5 cm were measured. Tree competitive status of all trees was visually assessed as dominant, codominant, or suppressed based on the total height of their crowns and the percentage of crown projection. Regeneration of tree species was measured in three subplots of 4 m² set equidistantly along the middle line parallel to y-axis and was categorized by height classes as: (i) seedlings (h < 50 cm); (ii) short saplings (50 \leq h < 150 cm); and (iii) tall saplings (≥ 150 cm and DBH< 5 cm – Dobrowolska & Veblen 2008).

Stand structure

Prior to statistical analysis, the dasometric data were examined to check their uniFig. 1 - Location of the study area on Tannourine Cedar Forest Nature Reserve on the Lebanese map (TCFNR - left), a satellite image of the extent of TCFNR (upper right – Google Earth[®], 2015), and the plot distribution within TCFNR (lower right).



variate distribution and the validity of assumptions of the analysis of variance, using the Kolmogorov-Smirnov's and Levene's tests, respectively. When the data distribution did not fit a normal curve, the data were subjected to a square root transformation. The results in tables are presented as means with their standard deviation for the untransformed variables. Once it was identified that the basic requirements were met, the data were analysed statistically using the Student t-test to compare the means of DBH, basal area and height between the two levels of infestation for all identified species. Chi-square test was applied to check the dependence between the infestation and the regeneration of the different species encountered in the plots (Sokal & Rohlf 1995). Null hypotheses were rejected at the p < 0.05 level and all analyses were run using the package SPSS[®] ver. 15.02 (http://www.spss.com). It should be noted that Pirus syriaca was not included in the analysis because it was found only in one infested guadrate. The frequency distribution among diameter classes was plotted for Cedrus libani, Prunus ursina and Quercus infectoria. The four-parameter Weibull function was applied to compare quantitatively the forest structure parameters between infested and non-infested plots (Navarro-Cerrillo et al. 2013). The dynamic curve fitting method of the statistical package SigmaPlot® (Systat Software, Inc. - http://systatsoftware.com/products/ sigmaplot/) was used to calculate the Weibull peak fitting, and the c parameter values were used for the interpretation as follows: (i) when o<c<1, it shows an exponential distribution and indicates that there are abundant young individuals in the stand plot and the regeneration status of the species is very good; (ii) when 1<c<2.6, a positively skewed Weibull pdf distribution (with a right tail) is suggested. It reflects a right-skewed distribution of age and indicates a few young individuals compared to the individuals of average age, meaning that the regeneration status is medium; (iii) when 2.6<c<3.7, the coefficient of skewness is nearly zero and the Weibull pdf distribution may approximate the normal pdf (with no tail); (iv) when c>3.7, the distribution is negatively skewed (with left tail) and reflects a poor regeneration status.

Spatial pattern of association

A crown projection map of all stands and the vertical structure of two selected transects were sketched for visual representation of the spatial distribution of the Lebanese cedars and the associated species. Ripley's K-function and the O-ring statistic were applied to quantify the relationships along spatial patterns (Woodall & Graham 2004). The univariate form of the Ripley's K function was used to describe the general patterns of points, whereas the bivariate form was used to describe the relationships between two different patterns of points, e.g., between regeneration and adult trees, and between Cedar trees and other species (Fortin & Dale 2005). Because Ripley's K is a cumulative function and requires to be interpreted with care, L(d) the square root transformation of K(d)was used (Wiegand & Moloney 2004). The O-ring function, which is a transformation of the pair correlation function [g(r)], was also used. Edge effects were corrected in both analyses using the toroidal correction method (Fortin & Dale 2005). Analyses were performed for a distance of one to 10 meters at 0.5 m intervals (the lag distance). Tests were run separately for each of the

two levels of infestation. Confidence boundaries (simulation envelopes) were calculated using a Poisson's process model for the number of points in the sample (Wiegand & Moloney 2004). Models were randomly simulated 999 times using a Monte Carlo method, and the minimum and maximum values were set as the 99percentile confidence boundaries. Values beyond these boundaries were considered significant and plotted as filled dots in the figures (Sánchez Meador et al. 2009). Spatial patterns were evaluated using the software Programita (Baddeley & Turner 2005) and goodness-of-fit (GOF) tests were performed to assess the potential underestimation of type I error.

Results

Stand structure

Cedrus libani was the dominant species in all the plots. The other species found in the reserve area were Acer hermoneum, Juniperus excelsa, Juniperus oxcycedrus, Pirus syriaca, Prunus ursina and Quercus spp., mixed with shrub species such as Loniceranum mularifolia Jaub. & Spach, Berberis libanotica, Cotoneaster nummularia Fisch & Mey, and Rosa canina Boiss. The total density of trees with DBH > 5 cm was 975 stems ha1 in the infested stands, distributed among Cedrus libani (67.5%), Quercus infectoria (14.5%), Prunus ursina (9.8%), Acer hermoneum (3.4%), Juniperus oxycedrus (2.1%), J. excelsa (1.7%), and Pirus syriaca (0.8%). Furthermore, the density was lower (600 stems ha¹) in the non-infested stands with the presence of Cedrus libani (80.5%), Quercus infectoria (8.3%), Prunus ursina (6.9%), and Juniperus excelsa (4.2%). Lebanon cedar total density (including trees with DBH < 5 cm) was significantly higher

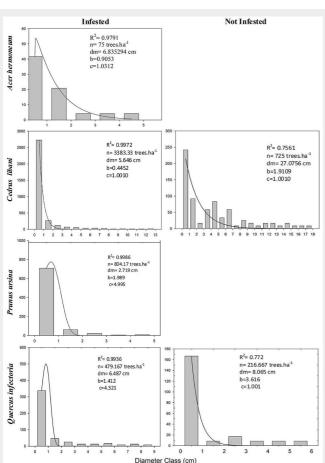
Tab. 1 - Tree density, DBH, basal area and height of the main tree species found in the studied plots in Tannourine Cedar Forest Nature Reserve. Values are means ± standard deviation. (Lower row): Student t-test statistics and its p-value (in parentheses); (*): significantly different values; (‡): density of trees with DBH>5 cm.

Species	DBH (cm)		Basal area (m² ha ⁻¹)		Total Height (m)		Tree Den (stems ha	ha ⁻¹)	
• –	Infested	Not-infested	Infested	Not-infested	Infested	Not-infested	Infested	Not-infested	
Acer hermoneum	6.84 ± 7.83	2.60 ± 1.13	0.20 ± 0.44	0.01 ± 0.01	2.10 ± 1.52	1.64 ± 1.29	33	0	
(df = 17)	-0.75 (o=0.466)	-0.6 (p	(p=0.556) -0.41 (p=0.687)					
Cedrus libani	5.65 ± 14.48	28.78 ± 44.79	0.47 ± 4.68	5.52 ± 21.92	2.54 ± 3.72	9.60 ± 7.77	658	483	
(df = 868)	10.17 (p	<0.001)*	5.38 (p	<0.001)*	14.07 (p<0.001)*			
Prunus ursina	2.72 ± 3.35	2.60 ± 2.08	0.04 ± 0.11	0.02 ± 0.04	1.18 ± 1.02	0.95 ± 0.61	96	42	
(df = 243)	-0.18 (o=0.856)	-0.95 (o=0.342)	-1.59	(p=0.114)			
Quercus sp.	6.20 ± 9.94	8.07 ± 14.88	0.27 ± 0.67	0.55 ± 1.62	2.43 ± 3.16	2.87 ± 4.04	142	50	
(df = 146)	0.79 (o=0.430)	1.42 (o=0.158)	0.60	(p=0.549)			
Juniperus sp.	11.12 ± 14.92	24.63 ± 27.78	0.66 ± 1.72	2.33 ± 3.76	2.96 ± 2.90	5.29 ± 4.45	38	25	
(df = 20)	1.40 (1	o=0.177)	1.41 (o=0.175)	1.32	(p=0.200)			

(p<0.001) in the infested than in the non-infested stands (3383 vs. 725 stems ha⁻¹, respectively). Mean diameters of Lebanon cedar ranged from 28.78 cm in non-infested stands plots to about 5.65 cm in infested stands (p<0.001 – Tab. 1). Tree basal area and total height were also significantly different (p<0.001) among infested (0.47 m² ha⁻¹ and 2.54 m, respectively) and non-infested stands (5.52 m^2 ha⁻¹ and 9.60 m, respectively). Acer hermoneum, Prunus ursina, Juniperus sp., and Quercus sp. showed no significant difference in the studied dasometric variables (Tab. 1). The Chi-square test showed a significant dependence of the regeneration of Lebanon cedar on the level of infestation (p<0.001), but the dependence was not significant for

0.8

other species (Tab. 2). Both infested and non-infested stands showed a reversed-J curve with decreasing density of larger diameter classes. The infested stands held more trees in the three smallest diameter classes, while the non-infested stands had more trees in larger diameter classes, and trees with DBH>70 cm that were missing in the infested stands (Fig. 2). The *c* parame-



Infested - Q12 Q11 Q9 Q7 Q13 0.6 o ring (r) 0.4 0.2 0.0 GoF(Q13)=100 GoF(Q12)= 100 GoF(Q11)=100 GoF(O9)=100 GoF(O7)= 100 GoF(O3)=100 0 2 4 6 8 10 12 Distance(m) 0.18 Not Infested 0.16 Q1 Q2 Q5 -0-• 0.14 0.12 0.10 ring(r) 0.08 0 0.06 0.04 0.02 0.00 GoF (Q5) = GoF (Q1) GoF (Q2) 0 2 4 6 8 10 12 Distance(m)

Fig. 2 - Diameter class histograms and corresponding fitted of four-parameter Weibull distributions (solid line) for *Cedrus libani* in two *Cephalcia tannourinensis* infestation level. The x-axis is uniform and covers 5 cm diameter intervals, while y-axis represents the frequency of individuals (stems ha⁻¹). R^2 , sample size (n), mean diameter (dm) and Weibull shape statistics (*b*, *c*) are reported in each diagram.

Fig. 3 - Spatial pattern of *Cedrus libani* in the two *Cephalcia tannourinensis* infestation level using the univariate form of the Ripley's K(d) function. The x-axis shows the distance in meters between trees and the y-axis shows the (r) and L(d) values.

ter of the cedar curve had a value of c=1.00 for both levels of infestation which indicates a very good regeneration status of Cedrus libani in both situations. Quercus infectoria, Prunus ursina and Acer hermoneum showed a diameter structure similar to Lebanon cedar, though showing less diameter classes and smaller mean diameter (< 25 cm for Prunus ursina and Acer hermoneum, and < 45 cm for Quercus infectoria). Acer hermoneum in infested stands and Quercus infectoria in non-infested stands had a good regeneration with c values close to 1.0 (c = 1.03 and c = 1.00 respectively). Both Quercus infectoria and Prunus ursina in infested stands showed poor regeneration status with c = 4.32 and c =4.99, respectively. It is worth to mention that Prunus ursina and Acer hermoneum did not have enough individual trees in the non-infested stands to be analysed.



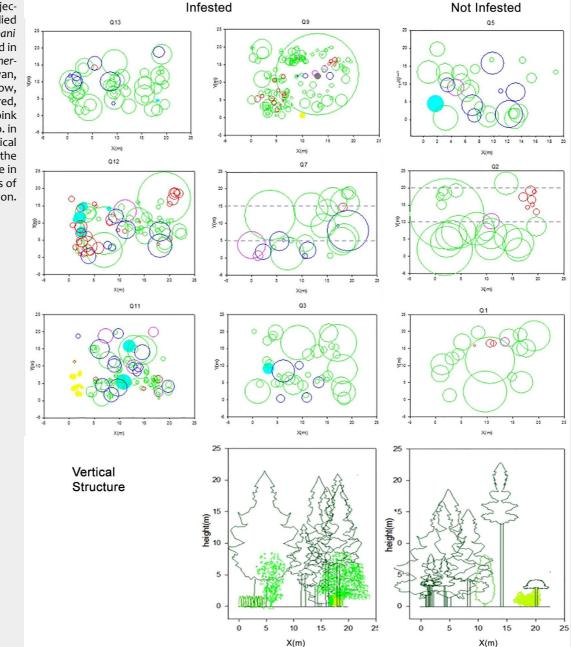
Tab. 2 - Chi-square test for independence between tree species regeneration and *Cephalcia tannourinensis* infestation level for the main tree species in the Tannourine Cedar Forest Nature Reserve.

Species	Pearson's Chi-square	Prob.	
Acer hermoneum	2.012	0.156	
Cedrus libani	35.055	<0.001	
Juniperus sp.	0.512	0.474	
Prunus ursine	3.270	0.071	

Spatial pattern

The O-ring (r) and L(r) statistics of the cedar of Lebanon were always above zero in all plots (Fig. 3), which reflects a general tendency of positive spatial dependence among *Cedrus libani* trees. In both infested and non-infested stands, values decreased with larger distance and approached a value of zero. However, the infested

stands reached larger values in comparison with the non-infested ones. Moreover, the trees were clustering up a distance of 6 to 10 meters in infested stands, as compared to a distance of 2 to 7 meters in non-infested ones (Fig. 3). The tendency to aggregation is also visually observed in the vertical and crown projection map in Fig. 4. A similar trend can be noticed in Fig. 5,



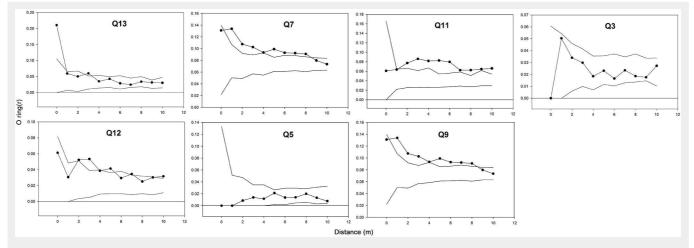
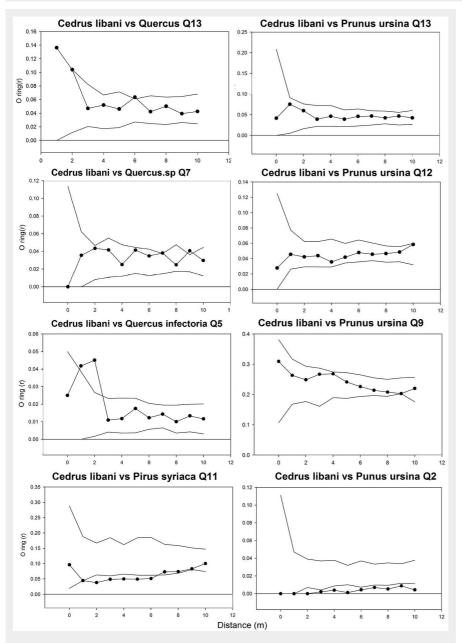
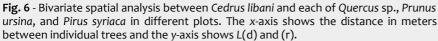


Fig. 5 - Spatial patterns and relationships between mature and juvenile trees of *Cedrus libani* using the bivariate form of the Ripley's K(d) function. The x-axis represents the distance in meters and y-axis represents the (r) and L(d) values.





where a positive spatial relationship between mature and juvenile individuals of Lebanon cedar is shown. The spatial correlation peaks at a distance < 2 m and then decreases and becomes irregular for larger distances. The (r) statistic varies between a minimum of 0.02 and a maximum of 0.2 over the studied plots. The spatial relationship between the cedar of Lebanon and other species (Quercus sp., Prunus ursina, and Pirus syriaca) did not show a consistent trend with the distance (Fig. 6). The L(r) for the cedar of Lebanon and the oak species was always above zero, and the O-ring (r) peaks at a distance of 2 m in most of the plots. These observations were explained by the presence of a significant positive spatial correlation between Cedrus libani and Quercus infectoria for distances lower than two meters. L(r) values were negative at all the distances between the cedar of Lebanon and Pirus syriaca with (r) peaking at a distance as small as zero (Fig. 6), showing a significant negative spatial association between the cedar of Lebanon and Pirus syriaca. L(r) value was highly variable between the cedar of Lebanon and Prunus ursine (Fig. 6). Thus, the spatial association between Cedrus libani and Prunus ursina showed three different tendencies: a nonsignificant positive relationship, a significant negative relationship and a none significant relationship between these two species. Finally, the analysis of the crown projection maps and the vertical structure (Fig. 4) showed that the TCFNR presents dense cedar stands where the overstory is mainly constituted by big old cedar trees with wide canopies. whereas the understory is composed by younger cedar individuals and other species.

Discussion

The cedar web-spinning sawfly is a specific pest of cedar species. The larvae cannot feed on needles of other coniferous species and they die when placed on the needles of Juniperus excelsa, Abies silica, Pinus pinea and Pinus halepensis. Also, the female sawfly is not capable of laying eggs

Stand structure and regeneration of Cedrus libani

on tree species other than the cedar of Lebanon (Nemer 2008). This specificity of the web-spinning sawfly to cedars determines the amount of growth damage this pest can cause to the cedar of Lebanon and explains the significant dependence of its dasometric variables (DBH, basal area and total height) on the level of infestation. Contrastingly, there was no significant differences in dasometric parameters for the other species, especially the Juniperus sp. The severe outbreak of Cephalcia tannourinensis in 1997 in TCNFR caused the death of a high number of adult trees (Nemer et al. 2007, Sattout & Nemer 2008). This seems to be clearly related to the higher number of young individuals and the lower DBH value of infested stands (DBH = 5.65 cm) compared to larger trees (DBH = 27 cm) in non-infested stands. The cedar of Lebanon is a light demanding species, but it is also characterized by its capability of surviving in partial shade during its early growth stages (Ducrey et al. 2008), which explains the good regeneration status and the high number of young individuals in all stands. Furthermore, the loss of large trees in the infested plots after 1999 has created large canopy openings with high levels of light in the understory. These new conditions produced by the cedar web-spinning sawfly are similar to those created by shelter-wood harvesting which are more favourable for the regeneration, survival and growth of young cedar trees (Boydak 2003). Therefore, the dependence of cedar regeneration on the level of infestation was expected. The abovementioned arguments also explain the increase of Lebanon cedar's relative density from 50% to 68% when trees with a DBH smaller than 5 cm are included. It also explains the higher relative density (70%) in the trees that are larger than 5 cm DBH in non-infested stands versus the 50% in the infested ones. The reversed J-shape distribution curve is typical of old-growth and uneven-aged stands where the number of trees decreases gradually with larger DBH as the results of competition for space and resources, especially for light (SETS 2007). The smaller DBH classes of the other species growing in the cedar stands are caused by the dominance of Cedrus libani in the Tannourine Cedar Forest Nature Reserve (SETS 2007), and its capacity to grow old and reach very large dimensions (Boydak 2003). The clustering of mature and juvenile cedar trees at a maximum distance of 2 meters seems to be related to the production of seeds from mature trees (> 30 years) and their localized dissemination under the dense canopy (El-Hanna et al. 1999). The 2-meters distance is very reasonable based on the width of canopy proiection that was observed in this study. The positive spatial dependence among the cedar of Lebanon has been related to the general competition that exists in any forest type. However, the higher and more widespread aggregation in infested stands

versus non-infested ones can be explained by the better regeneration in infested stands coupled with the discovery of a positive spatial relationship between juvenile and mature cedars. The spatial relationship of the cedar of Lebanon with other species cannot be analysed since the results were not consistent as in the case of Prunus ursina, or because the results were limited to one plot as in the case of Pirus syriaca. In addition to that, the only consistent positive correlation found between Cedrus libani and Quercus infectoria might be due to the fact that Quercus infectoria is mostly found in mixture with other species like Quercus calliprinos and cedar (El-Hanna et al. 1999).

Comparison of the structures and dynamics of *C. libani* under different levels of pest damage may produce significant changes in the structure and dynamics of population sizes and in the dynamic of the regeneration processes. Attention should be dedicated to stand structure of different forest types in relation with various climatic and site conditions, on both small and large scales, and the impact of recent and historical anthropogenic interventions, as well as the impact of climate change on different forest species, and more specifically, on endemic and threatened ones.

Silviculture is a useful strategy to decrease the range of the pest as well as preventing further spread by altering stand structures, tree species composition and improving tree vigor across the landscape (Waring & O'Hara 2005). These silvicultural treatments should be based on new silvicultural strategies that integrate maintenance and restoration of stand structures with individualized stand prescriptions within the context of broad-scale pest management systems.

Conclusion

The results of this study show a clear relationship between structures and dynamics of C. libani with the infestation level of Cephalcia tannourinensis, adding complexity to forest ecosystem management. However, forest stand structure is also known to be affected by local environmental and sites conditions, climate variables and human activities and disturbances. The lack of seedlings and small saplings reflects the perturbation of C. libani regeneration in relation to a gradient of Cephalcia tannourinensis infestation levels. The prohibition of tree cutting, controlled fire use and sustainable grazing in those forests in nature reserves and protected sites (Lebanese Ministry of Environment 2004), as the Tannourine Cedar Forest Nature Reserve, can exacerbate these problems conducting to very dense forests. Silviculture is an important part of an integrated pest management program and a decrease in silvicultural and anthropic pressure could lead to a change in the further development of the forest. The mismanagement of the forests, in addition to outdated and weak forest policies and laws, represents a serious issue in the field of forestry in Lebanon. Based on the result of this study, long-term forest management plans can contribute to reduce pest outbreak risk. Furthermore, there is an urgent need of updating Lebanese forest laws which allow cleanings, controlled grazing, and thinning as tools for forest management and biodiversity conservation.

Considerable additional research is required into silvicultural management modelling, such as dendrochronology studies (Linares et al. 2011). In particular, those related to pest and climate change impacts on cedar forest in Lebanon (Avcí & Carus 2005) may be useful in providing data on the relations between pest outbreaks, stand structure, species diversity, site history (fire control and logging), and climatic events.

Acknowledgments

Many thanks to the Centre for Applied Research in Agroforestry Development (IDAF) and ERSAF research group at the University of Cordoba (Spain), for their assistance and guidance in the elaboration of the methodology used on this research, in data analysis and processing, and in providing the needed materials to achieve field data collection. A debt of gratitude is also owed to Dr. Nabil Nemer and all the staff at Tannourine Cedar Forest Nature Reserve for allowing the access and helping in the fieldwork. This study would not have been possible without their diligent efforts and expertise.

References

- Avcí M, Carus S (2005). The impact of cedar processionary moth [*Traumatocampa ispartaensis* (Doganlar and Avcí) (Lepidoptera: Notodontidae)] outbreaks on radial growth of Lebanon cedar (*Cedrus libani* A. Rich.) trees in Turkey. Journal of Pest Science 78 (2): 91-98. - doi: 10.1007/s10340-004-0073-2
- Baddeley A, Turner R (2005). An R package for analyzing spatial point patterns. Journal of Statistical Software 12 (6): 1-42. - doi: 10.18637/jss. v012.i06
- Boydak B (2003). Regeneration of Lebanon cedar (*Cedrus libani* A. Rich.) on karstic lands in Turkey. Forest Ecology and Management 178: 231-243. - doi: 10.1016/S0378-1127(02)00539-X
- Dobrowolska D, Veblen TT (2008). Tree fall gap structure and regeneration in mixed Abies alba stands in central Poland. Forest Ecology and Management 255: 3469-3476. - doi: 10.1016/j.for eco.2008.02.025
- Ducrey M, Huc R, Ladjal M, Guehl JM (2008). Variability in growth, carbon isotope composition, leaf gas exchange and hydraulic traits in the eastern Mediterranean cedars *Cedrus libani* and *C. brevifolia*. Tree Physiology 28 (5): 689-701. - doi: 10.1093/treephys/28.5.689
- ECODIT (2009). Lebanon Forest and biodiversity conservation assessment. Web site. [online] URL: http://pdf.usaid.gov/pdf_docs/Pnadr357.p df

El-Hanna C, Hanna K, Assaf N, El riachy R, Habr A,

Munzer MH (1999). Les principaux arbres du Liban. Le Fascicule des essences forestières du Liban [The main trees of Lebanon. The forest species booklet of Lebanon]. Document prepared by the team of the Project Assistance for the Protection of the Green Cover in Lebanon, Ecologia Mediterranea, pp. 65. [in French]

- FAO (2003). Protection of the Lebanese cedar forests with particular emphasis on the new pest *Cephalcia tannourinensis* n. sp. Web site. [online] URL: http://www.fao.org/docrep/ARTI CLE/WFC/XII/o149-B1.htm
- Faria D, Mariano-Neto E, Martni AMZ, Ortiz JV, Montingelli R, Rosso S, Paciencia MLB, Bumgarten J (2009). Forest structure in a mosaic of rainforest sites: the effect of fragmentation and recovery after clear cut. Forest Ecology and Management 257: 2226-2234. - doi: 10.1016/ j.foreco.2009.02.032
- Fortin MJ, Dale MRT (2005). Spatial analysis, a guide for ecologists. Cambridge University Press, Cambridge, UK, pp. 358.
- Frazer GW, Wulder MA, Niemann KO (2005). Simulation and quantification of the fine-scale spatial pattern and heterogeneity of forest canopy structure: a lacunarity-based method designed for analysis of continuous canopy heights. Forest Ecology and Management 214: 65-90. - doi: 10.1016/j.foreco.2005.03.056
- González-Tagle MA, Schwendenmann L, Pérez JJ, Schulz R (2008). Forest structure and woody plant species composition along a fire chronosequence in mixed pine-oak forest in the Sierra Madre Oriental, Northeast Mexico. Forest Ecology and Management 256: 161-167. doi: 10.1016/j.foreco.2008.04.021
- Hitimana J, Legilishokiyiapi J, Thairo Njunge J (2004). Forest structure characteristics in disturbed and undisturbed sites of Mt. Elegon Moist Lower Montane Forest, western Kenya. Forest Ecology and Management 194: 269-291. doi: 10.1016/j.foreco.2004.02.025
- Jayapal R, Qureshi Q, Chellam R (2009). Importance of forest structure versus floristics to composition of avain assemblages in tropical deciduous forests of central Highlands, India. Forest Ecology and Management 257: 2287-2295. - doi: 10.1016/j.foreco.2009.03.010

Kint V, Robert DW, Noel L (2004). Evaluation of

sampling methods for estimation of structural indices in forest stands. Ecological Modelling 180: 461-476. - doi: 10.1016/j.ecolmodel.2004.04. 032

- Ladjal M, Deloche N, Huc R, Ducrey M (2007). Effects of soil and air drought on growth, plant water status and leaf gas exchange in three Mediterranean cedar species: *Cedrus atlantica*, C. brevifolia and C. libani. Trees 21 (2): 201-213. doi: 10.1007/s00468-006-0112-0
- Linares JC, Taïqui L, Camarero JJ (2011). Increasing drought sensitivity and decline of Atlas cedar (*Cedrus atlantica*) in the Moroccan Middle Atlas forests. Forests 2 (3): 777-796. - doi: 10.3390/f2030777
- McElhinny C, Gibbons P, Brack C, Bauhus J (2005). Forest and woodland stand structural complexity: its definition and measurement. Forest Ecology and Management 218: 1-24. doi: 10.1016/j.foreco.2005.08.034
- Mitri G, El Hajj R (2008). State of Lebanon's forests 2007. IUCN-2007-060, Association for Forests Development and Conservation, Beirut, Lebanon, pp. 128.
- Navarro-Cerrillo RM, Manzanedo RD, Bohorque J, Sánchez-Salguero R, Sánchez J, Miguel S, Solano D, Qarro M, Griffith D, Palacios G (2013). Structure and spatio-temporal dynamics of cedar forests along a management gradient in the Middle Atlas, Morocco. Forest Ecology and Management 289: 341-353. doi: 10.1016/j.for eco.2012.10.011
- Nemer N (2008). Biologie et écologie chimique de deux nouveaux ravageurs en cédraies libanaises: Cephalcia tannourinensis Chevin (Hym., Pamphiliidae) et Ernobius libanensis n.sp. (Col., Anobiidae) [Biology and chemical ecology of two new Lebanese cedar pests: Cephalcia tannourinensis Chevin (Hym., Pamphiliidae) and Ernobius libanensis n.sp. (Col., Anobiidae)]. MSc thesis, University Paris XI Orsay, Paris, France, pp. 218. [in French] [online] URL: http://www. theses.fr/2008PA112132
- Nemer N, Kawar NS, Kfoury I Frerot B (2007). Evidence of sexual attraction by pheromone in the cedar web-spinning sawfly. Canadian Entomologist 139: 713-721. - doi: 10.4039/n06-042

Poage NJ, Tappeiner JC (2005). Tree species and size structure of old -growth Douglas-fir forests

in central Western Oregon, USA. Forest Ecology and Management 204: 329-343. - doi: 10.101 6/j.foreco.2004.09.012

- Sánchez Meador AJ, Moore MM, Bakker JD, Parysow PF (2009). 108 years of change in spatial pattern following selective harvest of a ponderosa pine stand in northern Arizona, USA. Journal of Vegetation Science 20: 79-90.
- Sattout EJ, Nemer N (2008). Managing climate change effects on relic forest ecosystems: A program for Lebanese Cedar. Biodiversity 9: 122-130. - doi: 10.1080/14888386.2008.9712917
- SETS (2007). Flora biodiversity assessment and monitoring Tannourine cedar forest natural reserve. UNEP-GEF Project integrated management of cedar forests in Lebanon in cooperation with other Mediterranean countries. Final report. Hamra, Beirut, Lebanon, pp. 97. Web site. [online] URL: http://arztannourine.org/tan nourine/wp-content/uploads/2015/09/Flora-Bio diversity-Assessment-and-Monitoring-TCFNR .pdf
- Sokal R, Rohlf FJ (1995). Biometry: the principles of statistics in biological research. WH Freeman and Co., New York, USA, pp. 887.
- Sullivan TP, Sullivan DS, Lindgren PMF, Ransome DB (2009). Stand structure and the abundance and diversity of plants and small mammals in natural and intensively managed forests. Forest Ecology and Management 258: S127-S141. - doi: 10.1016/j.foreco.2009.06.001
- Wang X, Fang J, Tang Z, Zhu B (2006). Climatic control of primary forest structure and DBHheight allometry in Northeast China. Forest Ecology and Management 234: 264-274. - doi: 10.1016/j.foreco.2006.07.007
- Waring KM, O'Hara KL (2005). Silvicultural strategies in forest ecosystems affected by introduced pests. Forest Ecology and Management 209 (1): 27-41. - doi: 10.1016/j.foreco.2005.01.008 Wiegand T, Moloney KA (2004). Rings, circles and null-models for point pattern analysis in ecology. Oikos 104: 209-229.
- Woodall CW, Graham JM (2004). A technique for conducting point pattern analysis of cluster plot stem-maps. Forest Ecology and Management 198 (1): 31-37. - doi: 10.1016/j.foreco.2004. 03.037